

Cambridge International Examinations Cambridge International Advanced Subsidiary and Advanced Level

GEOGRAPHY

Paper 2 Advanced Physical Options INSERT

9696/22 May/June 2016

1 hour 30 minutes



READ THESE INSTRUCTIONS FIRST

This Insert contains all the Figures and the Photograph referred to in the questions.

This document consists of **5** printed pages and **3** blank pages.



Fig. 1 for Question 1

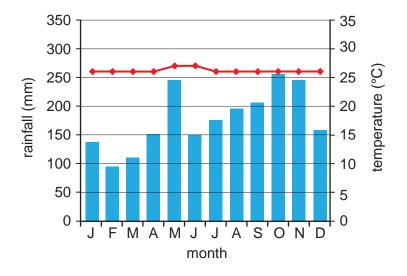


Fig. 1A Climate graph for a humid tropical environment

Medan, Sumatra, Indonesia (Latitude 3.5°N, 25m altitude, annual rainfall total 2125mm)

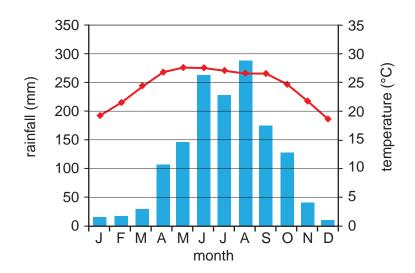


Fig. 1B Climate graph for a seasonally humid tropical environment

Luang Prabang, Laos (Latitude 19.8°N, 305 m altitude, annual rainfall total 1443 mm)

Photograph A for Question 3

Some coastal landforms



Fig. 2 for Question 5

The distribution of tectonic plate margins

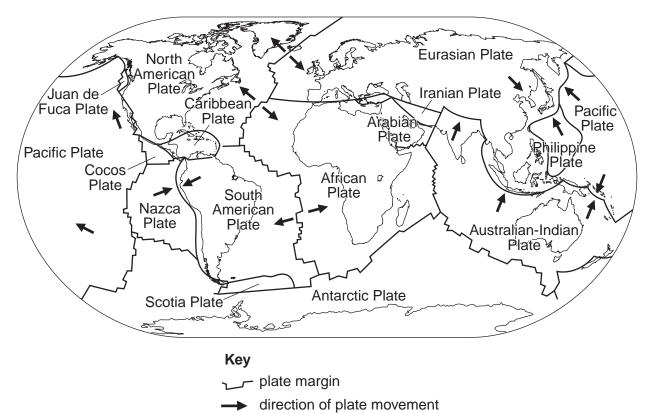
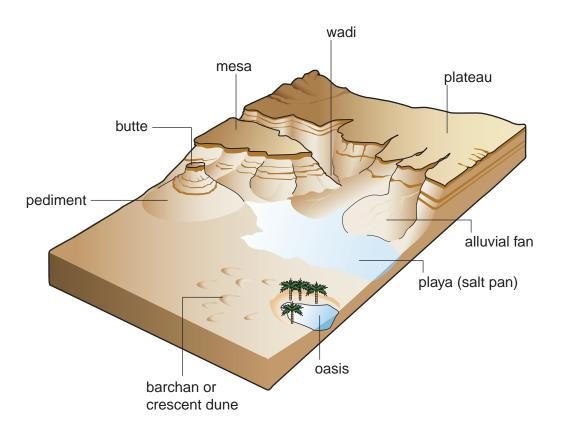


Fig. 3 for Question 7

Landforms in an arid environment



6 BLANK PAGE

© UCLES 2016

7

BLANK PAGE

BLANK PAGE

Permission to reproduce items where third-party owned material protected by copyright is included has been sought and cleared where possible. Every reasonable effort has been made by the publisher (UCLES) to trace copyright holders, but if any items requiring clearance have unwittingly been included, the publisher will be pleased to make amends at the earliest possible opportunity.

To avoid the issue of disclosure of answer-related information to candidates, all copyright acknowledgements are reproduced online in the Cambridge International Examinations Copyright Acknowledgements Booklet. This is produced for each series of examinations and is freely available to download at www.cie.org.uk after the live examination series.

Cambridge International Examinations is part of the Cambridge Assessment Group. Cambridge Assessment is the brand name of University of Cambridge Local Examinations Syndicate (UCLES), which is itself a department of the University of Cambridge.